

# WEST CRAIGS SOUTH, GLASGOW ROAD, EDINBURGH



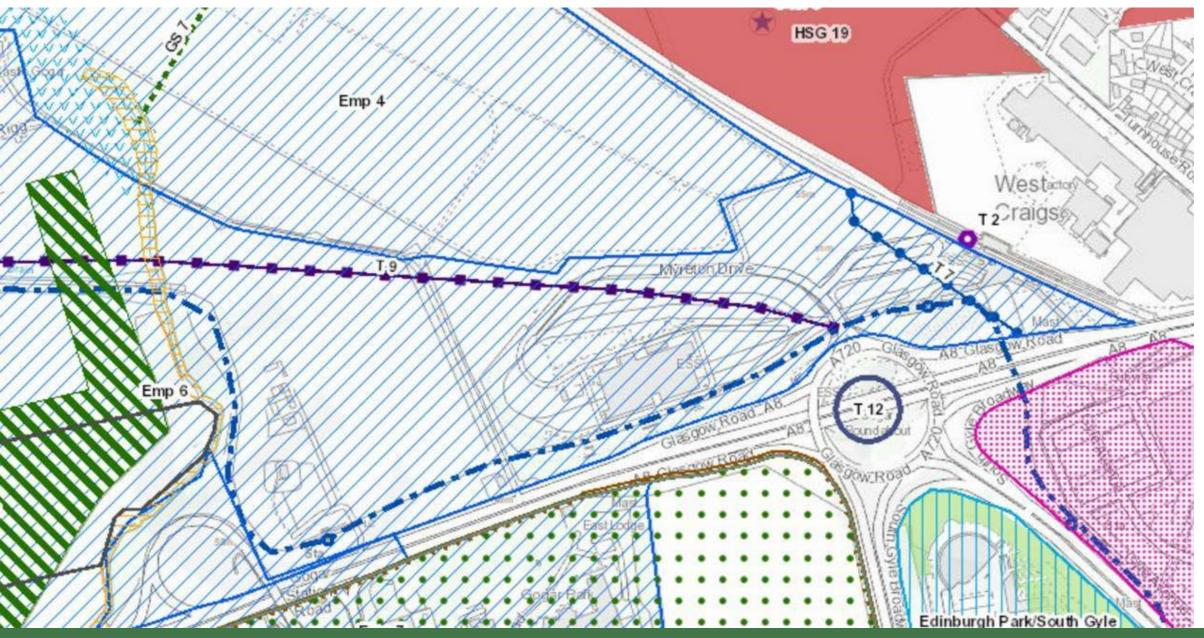
### Planning Policy

Development of the West Craigs South site is supported in planning policy terms by the South East Scotland Strategic Development Plan (2013) ('SESplan'), and the Edinburgh Local Development Plan (2016) ('LDP').

Within the SESplan, the site falls within the wider West Edinburgh Strategic Development Area, which is identified for future growth and development.

Within the Local Development Plan, the site falls within the wider 'International Business Gateway' development allocation (Policy EMP 6), which supports in principle housing as a component of business-led mixed use development.

The Local Development Plan also identifies the proposed alignment of a new Gogar Link Road (Transport Proposal T9). Part of this new proposed road travels through the site. This road alignment has been incorporated into the overall masterplan for the proposed development.

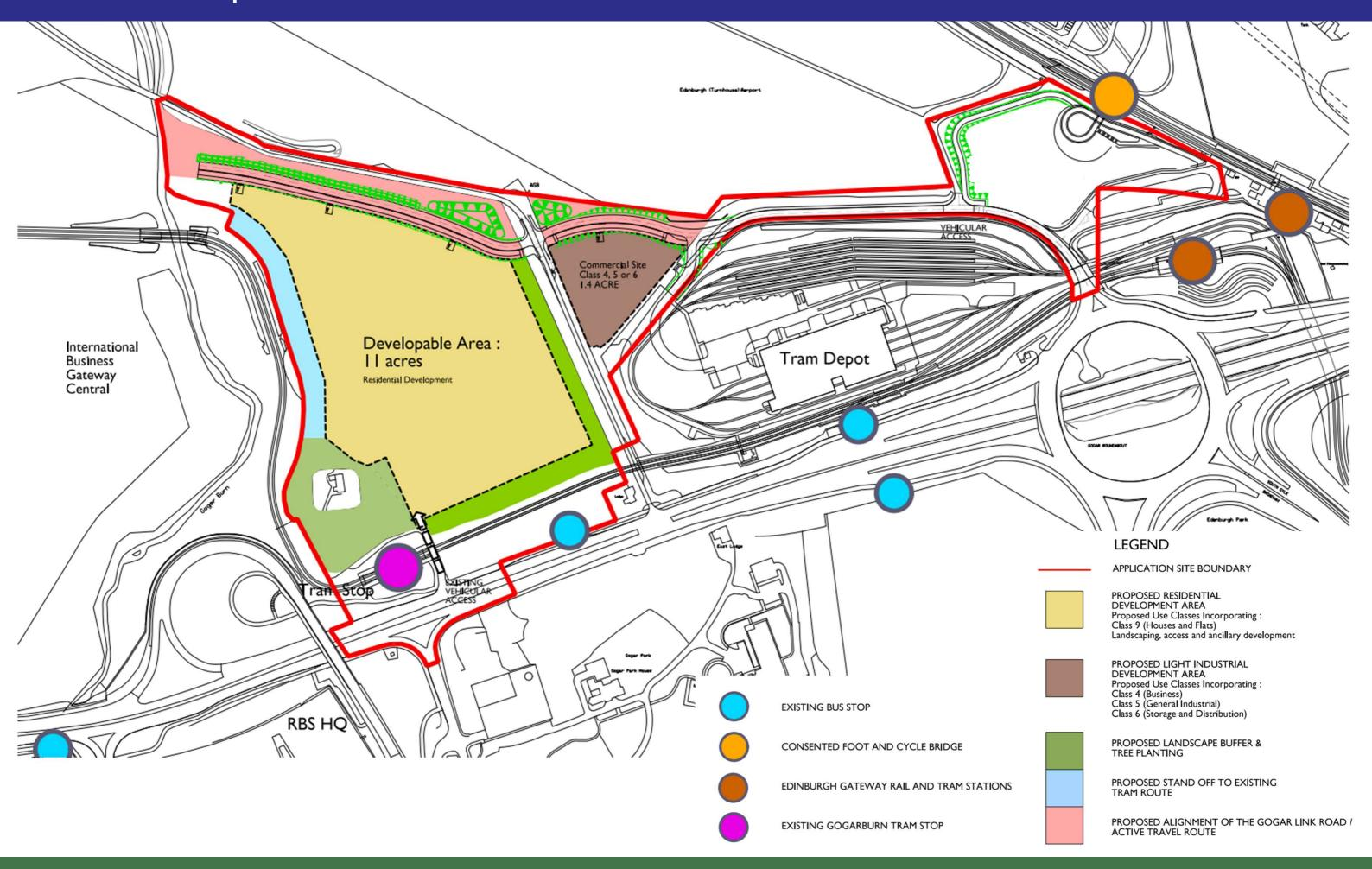


# **Future Development**

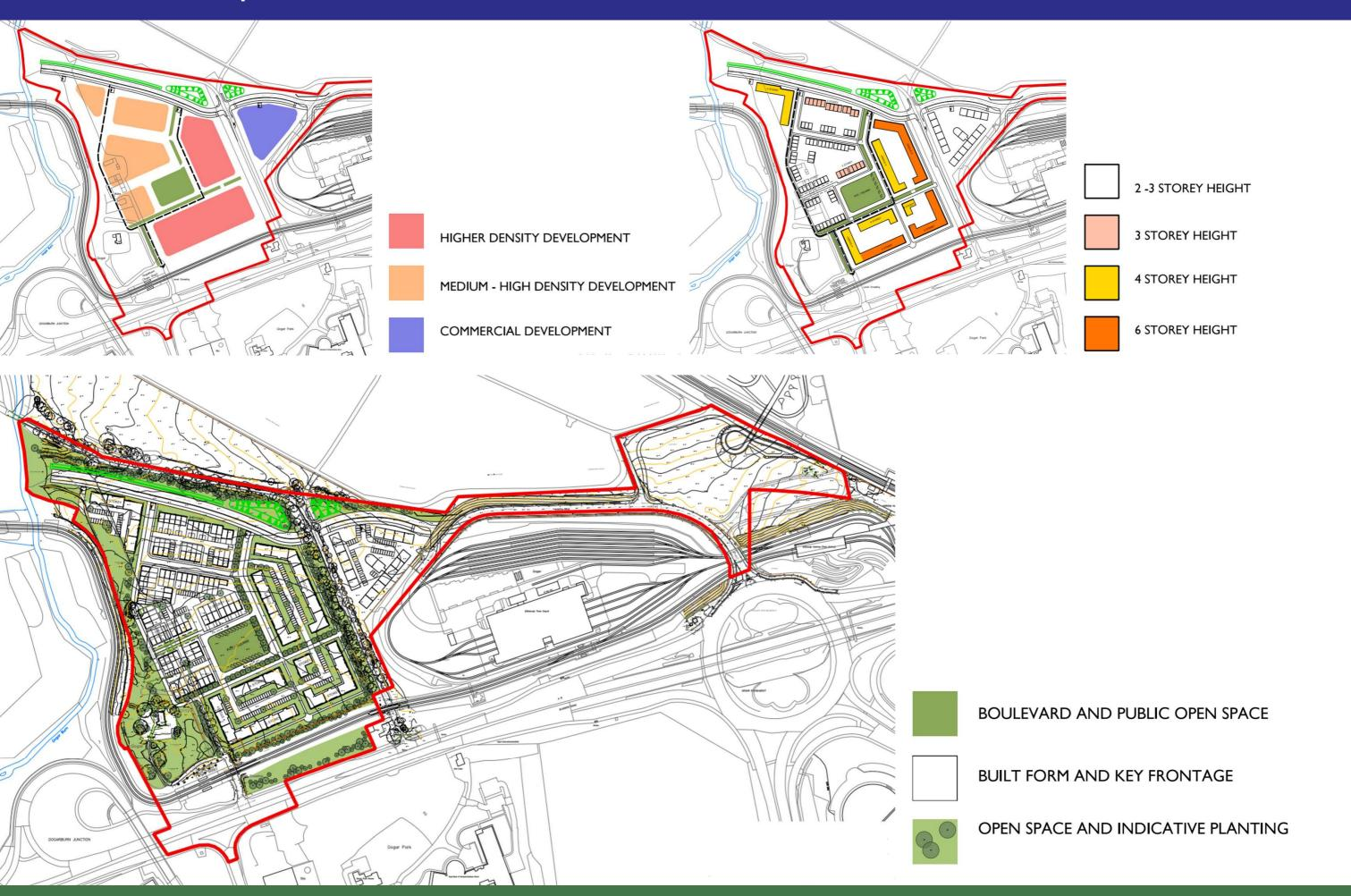


**Aerial Photograph Showing Future Development of Adjoining Land** 

# Draft Masterplan



# Draft Masterplan



Your views are important to us, please remember to leave your feedback.